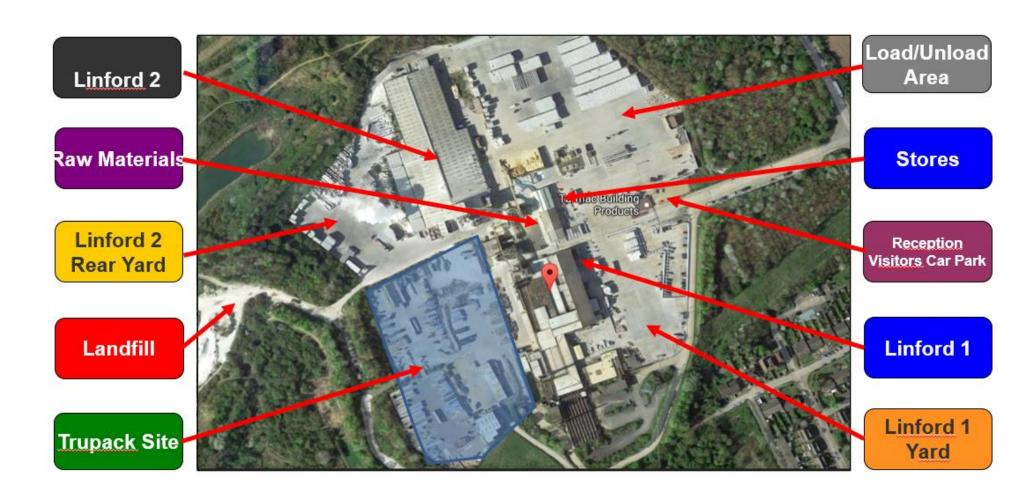
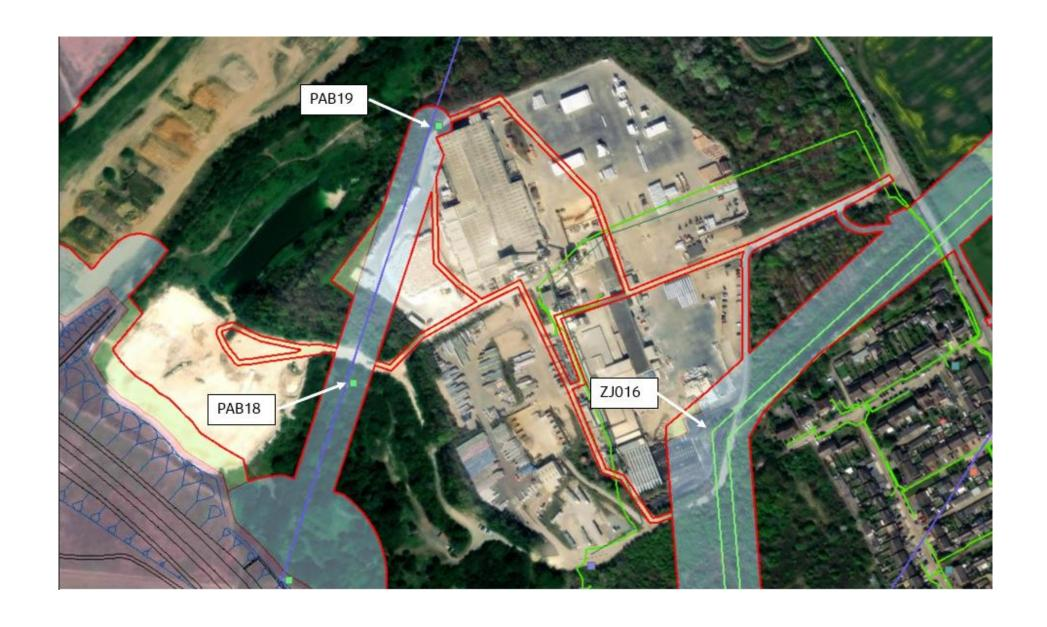
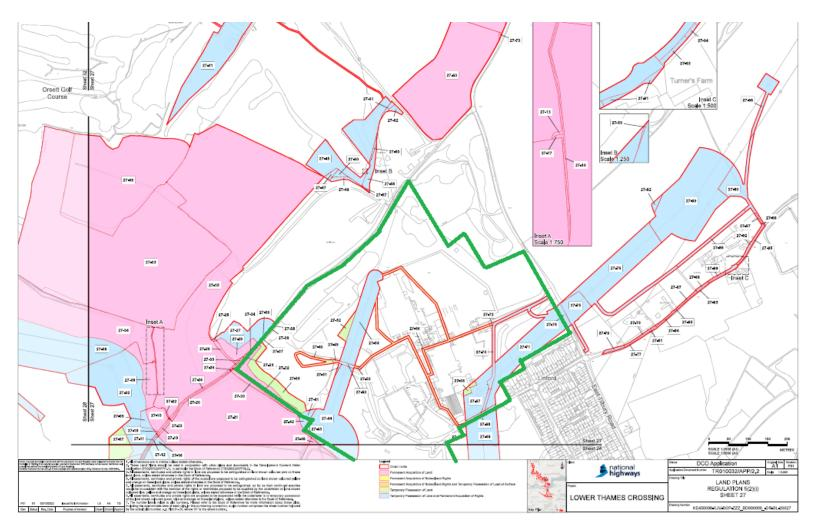
Tarmac Site Map



Tarmac Site with Pylon Positions



Land Plan (Sheet 27) with Tarmac's Indicative Boundary Overlaid



Tarmac's indicative Boundary

Tarmac Landfill Area subject to EA Permit and Land Restoration

